# Climate Change and Human Response in the Semi Arid Near East

Funding: NASA ESE/IDS (12/96 to 12/99)

Group: Yale Center for Earth Observation

Subprojects:

- Large scale climate, landscape\*\* and hydrology (Smith et al.)
- Hyperspectral crop yield analysis
  (Thenkabail et al.)
- Farming systems (Hole et al.)
- Epidemiology and landscape change (Wilson et al.; U. Mich.)

(\*\* This presentation)

## Characteristics of the Middle East Region

- Semi-arid climate; strong climate gradients
- Degraded landscape
- Rapid population growth
- Shifting economic/agricultural strategies

# LC/LU in a dynamic arid landscape

Outline:

Climate and Terrain

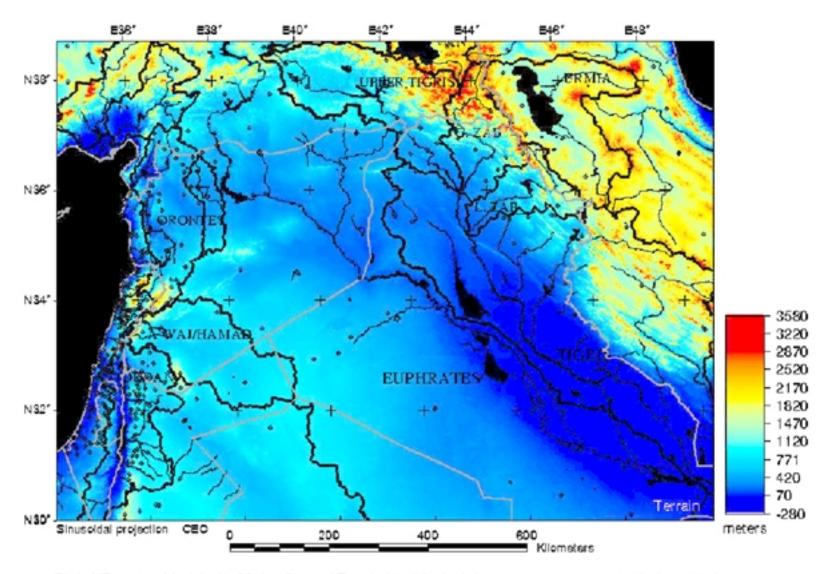
Land cover classification

**Snow variability** 

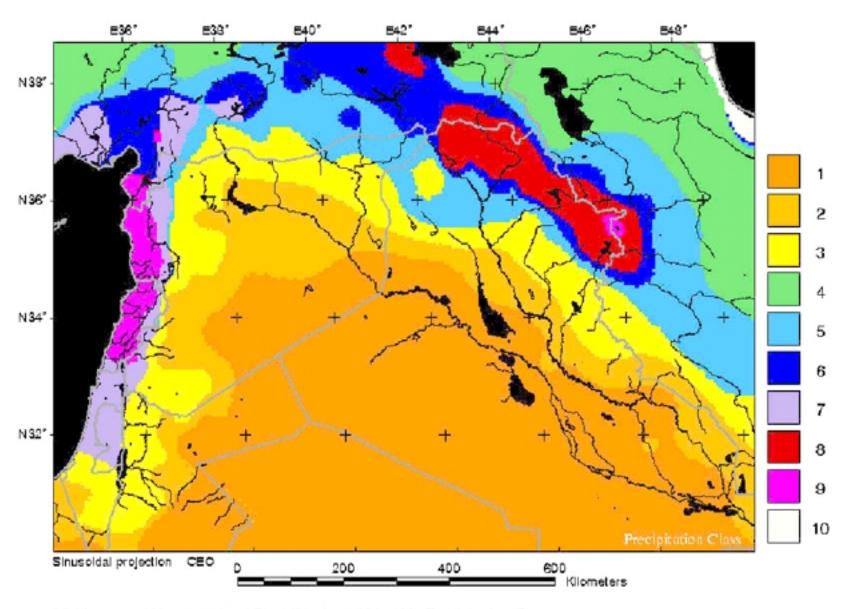
Irrigation variability

Rainfed agriculture variability

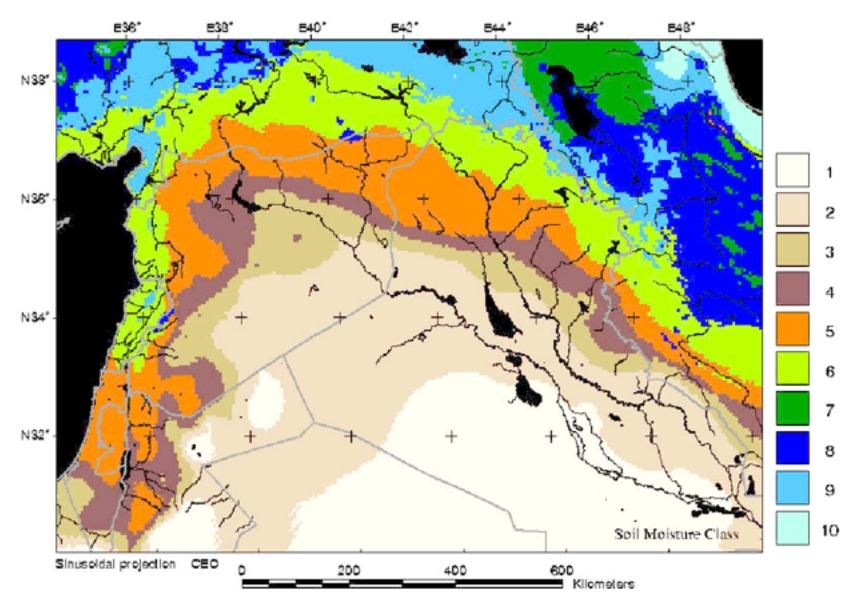
Discussion



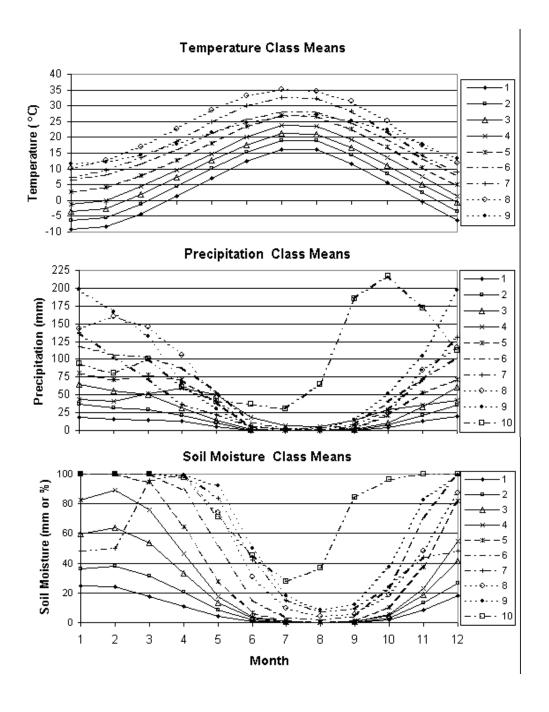
Digital Elevation Model with 30 Arc Second Resolution (black circles represent meteorological stations)

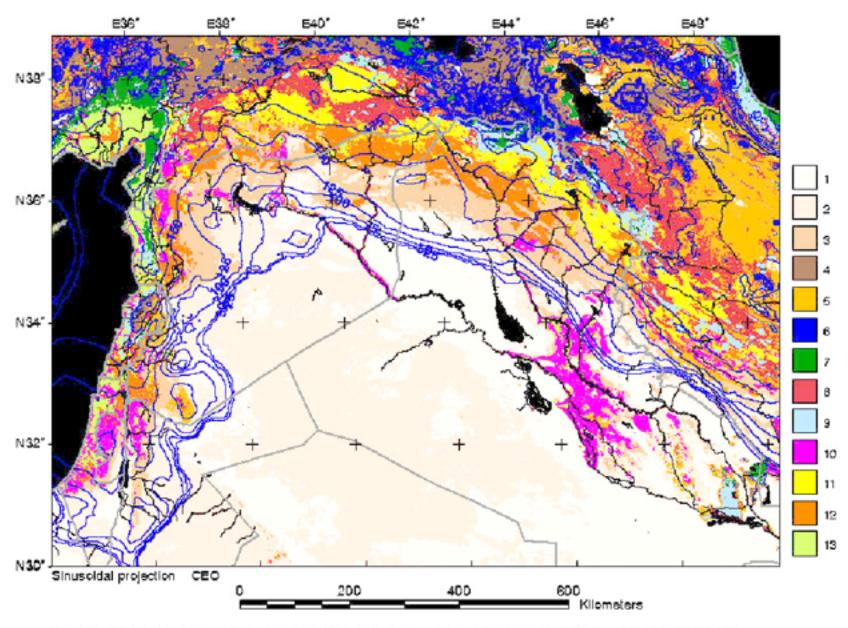


Multitemporal Unsupervised Classification of Monthly Precipitation Data



Multitemporal Unsupervised Classification of Monthly Soil Moisture Data





SWAP13 Multitemporal Unsupervised Classification of 1km Composite NDVI (10/1992-09/1993)

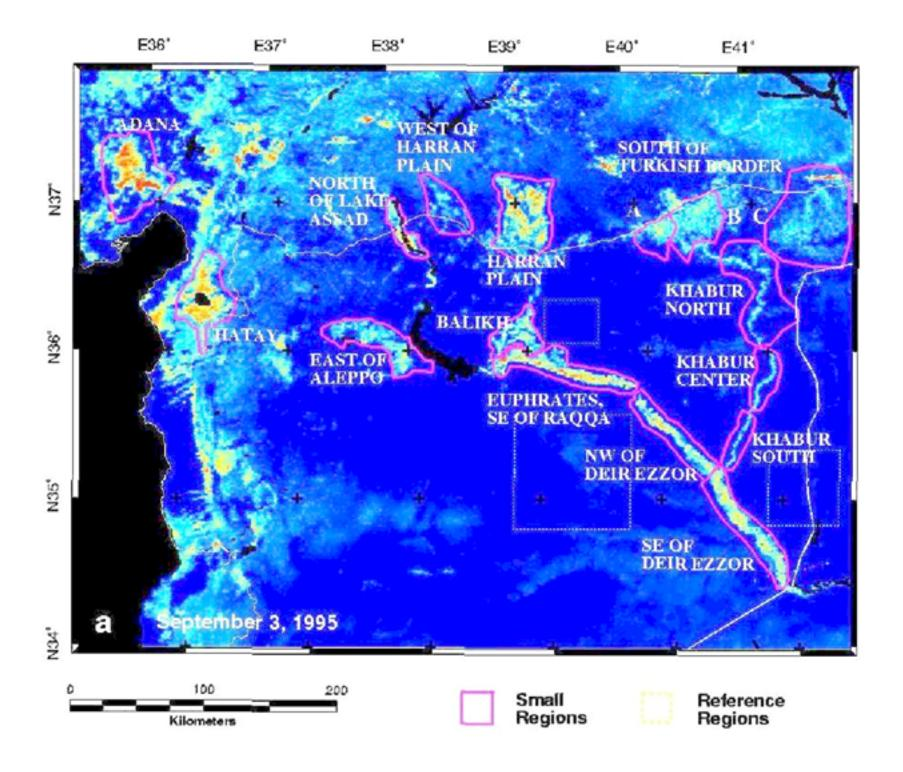
## Problems in the satellite estimation of irrigated area

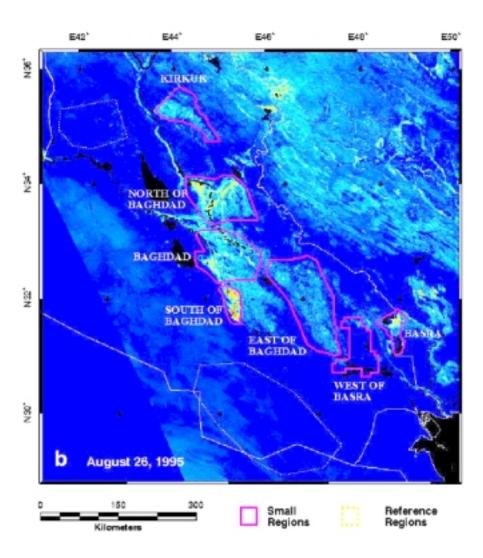
Detection of spring supplemental irrigation is difficult. We focus on summer crops.

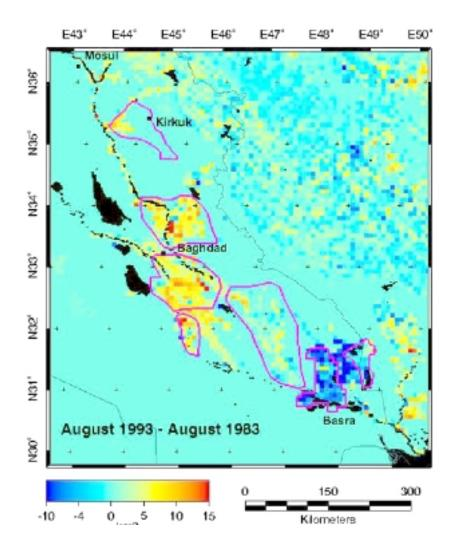
Phenology of irrigated crops mimics other landcovers. We use other factors such as terrain to reduce misidentification.

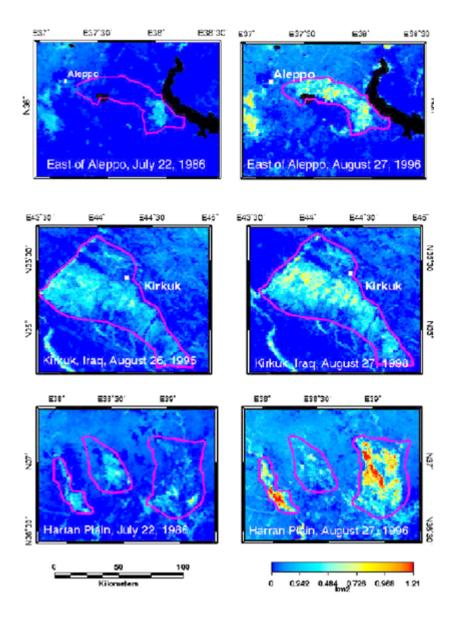
Broad size distribution of irrigated fields ( $F(A)=C A^m$ ; m=-1.9). Small fields dominate. We combine Landsat and AVHRR data.

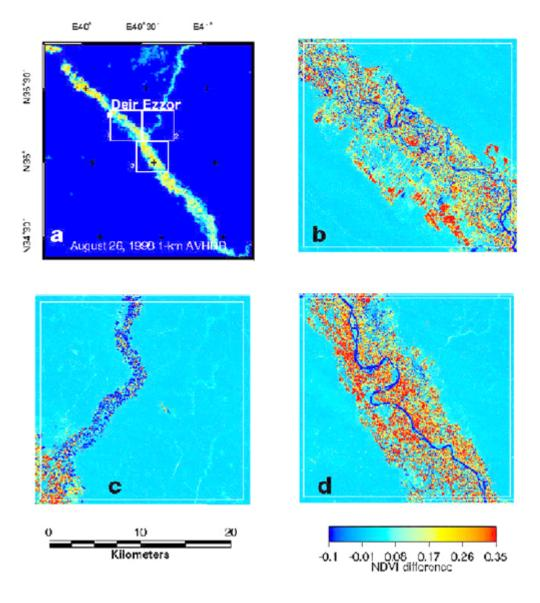
Sensor and orbit drift. We use a desert reference area.

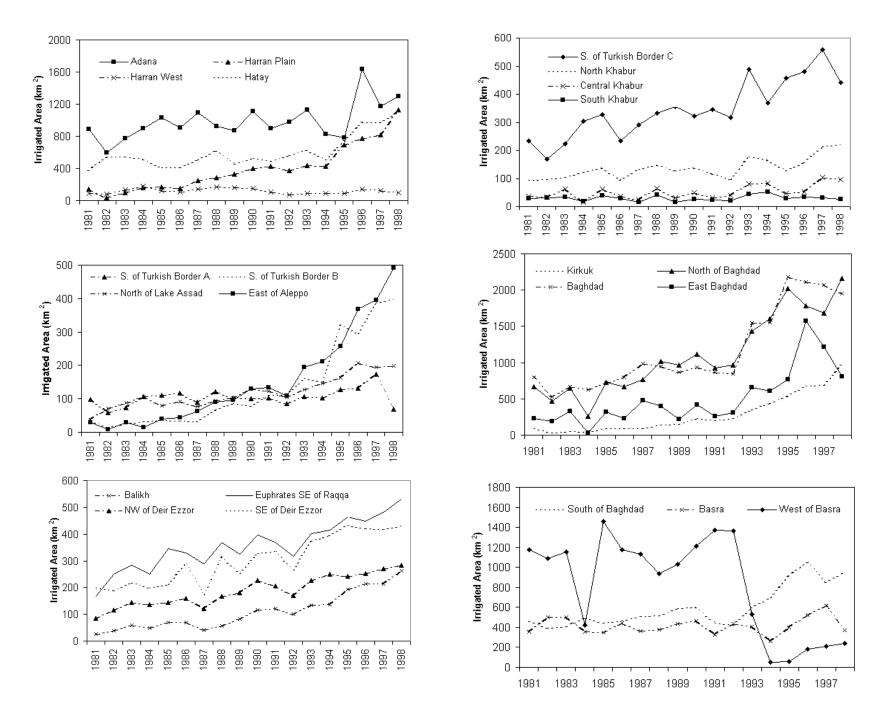












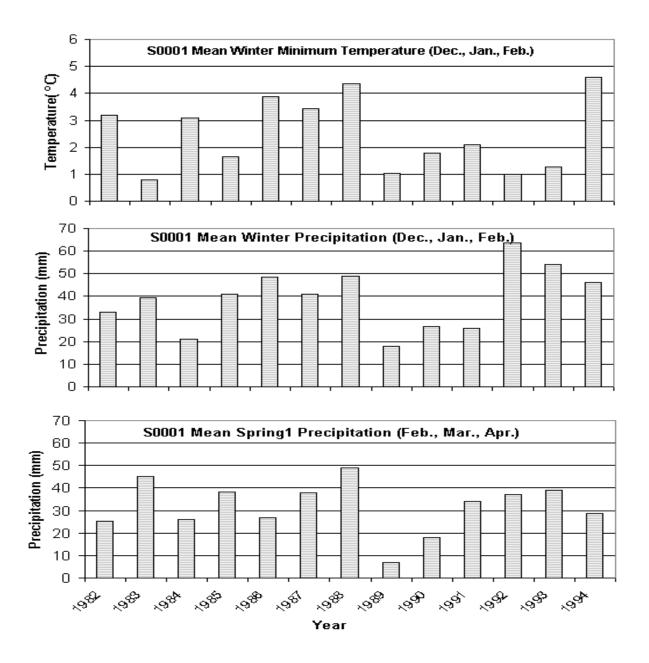
#### **Correlation of Climate and Spring Vegetation**

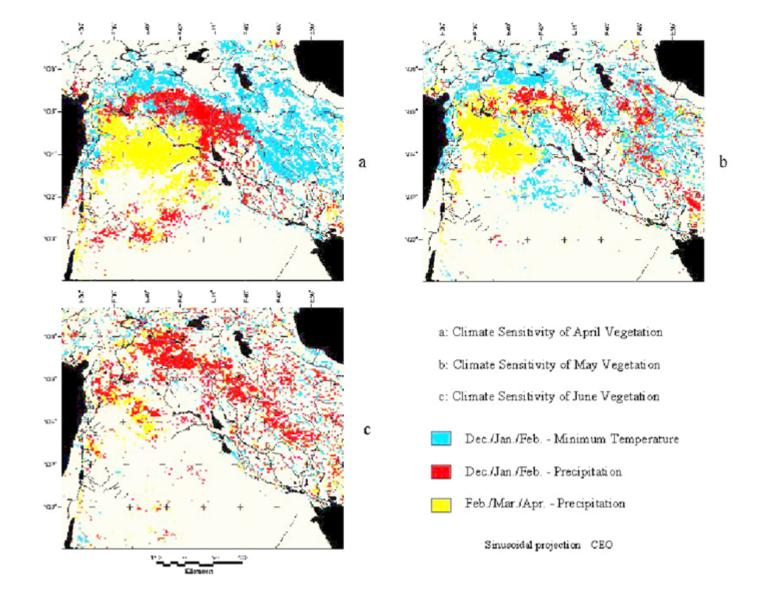
Datasets: 12 years (1983-1994) AVHRR NDVI and climate indices from a cluster of six WMO stations in NW Syria.

Methods: Compute the correlation coefficients (R) between April, May and June NDVI and 16 climate indices. Select the three most important climate indices.

Results: Winter (DJF) precipitation and minimum temperature and Spring (FMA) precipitation influence specific vegetation zones in different months

$$R = \sum_{i=1}^{12} (N_i - \overline{N})(C_i - \overline{C}) \times (\sum_{i=1}^{12} (N_i - N)^2 \times \sum_{i=1}^{12} (C_i - \overline{C})^2)^{-1/2}$$





#### Landscape Issues in the Middle East

- Degraded land + restoration
- •Water Resources
- Sensitivity to Climate Change
- Changing Agricultural Strategies
- Landscape "drivers"
- --Government decisions
- --Globalization / Population
- --Oil money / end of oil
- --Gulf war / embargo
- --Peace process
- -- Upstream water consumption
- --Bedouin family structure

## **Overcoming Technical Limits**

- •Improved ET (L-7)
- •Crop Yield (L-7, EO-1)
- •LC/LU (L-7, Modis)
- Saline Soils (Aster)
- Soil Moisture (Light SAR)
- Climate Sensitivity (MODIS)
- Rangeland (L-7, MODIS)