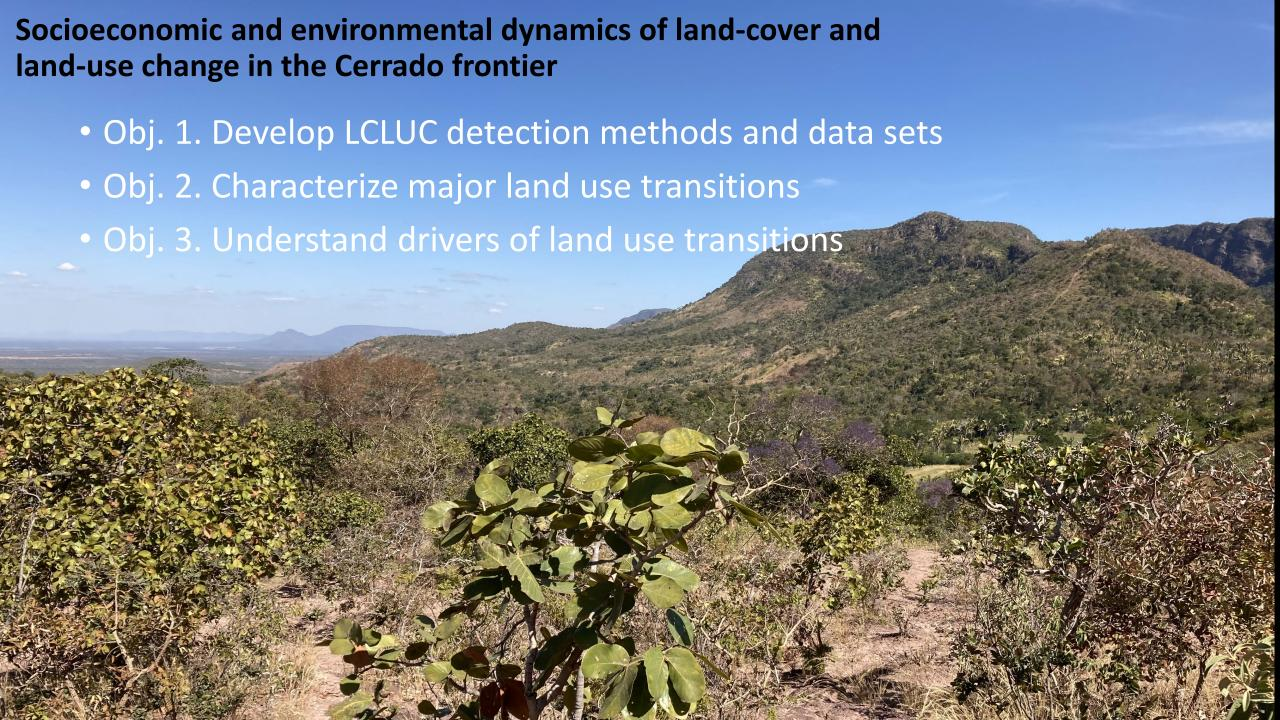


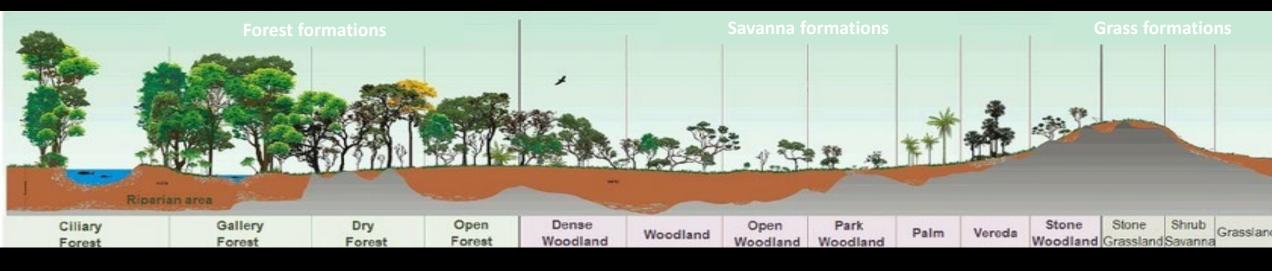


Institutions and collaborations

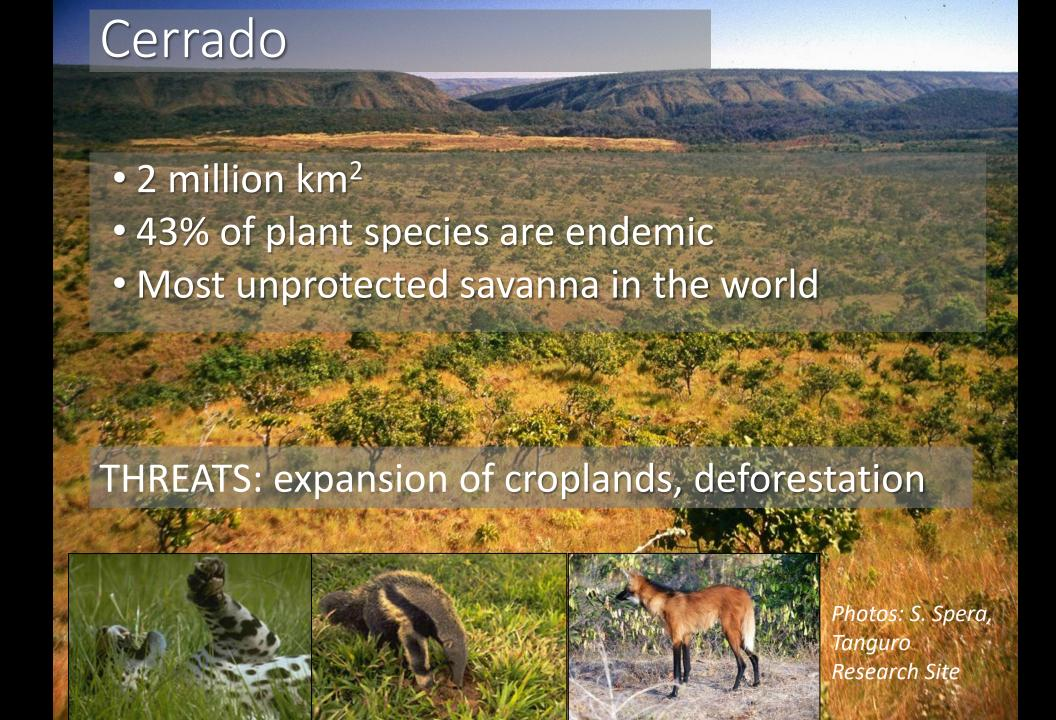


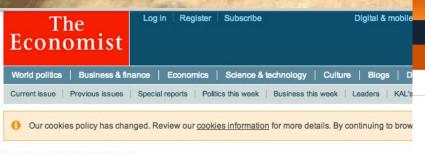


Cerrado physiognomies









Brazil's agricultural miracle

How to feed the world

The emerging conventional wisdom about world alternative

Aug 26th 2010 | From the print edition





Money Game



Welcome To Mato Grosso, The Giant Swath Of Land That's Feeding The Entire World



IN A remote corner of Bahia state, in north-eastern Brazil, a vast new farm is springing out



. 21. 2012. 9:59 AM | 6 130.796 | 💆 25

FORTU

Home Video Business News

Markets

Term Sheet

JANUARY 19 2008: 5:31 PM EST

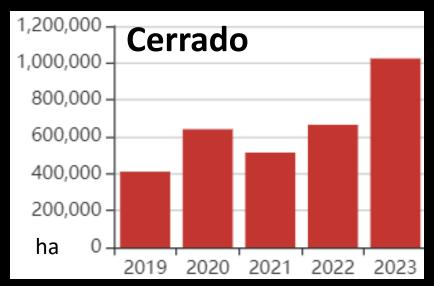
Soylandia (pg. 2)

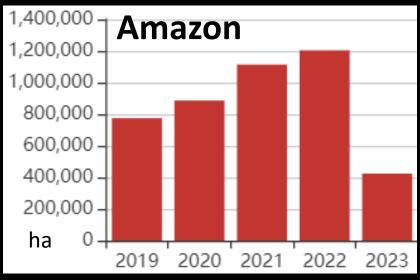
By Susanna B. Hecht and Charles C. Mann

"It was a much bigger assault on an ecosystem than

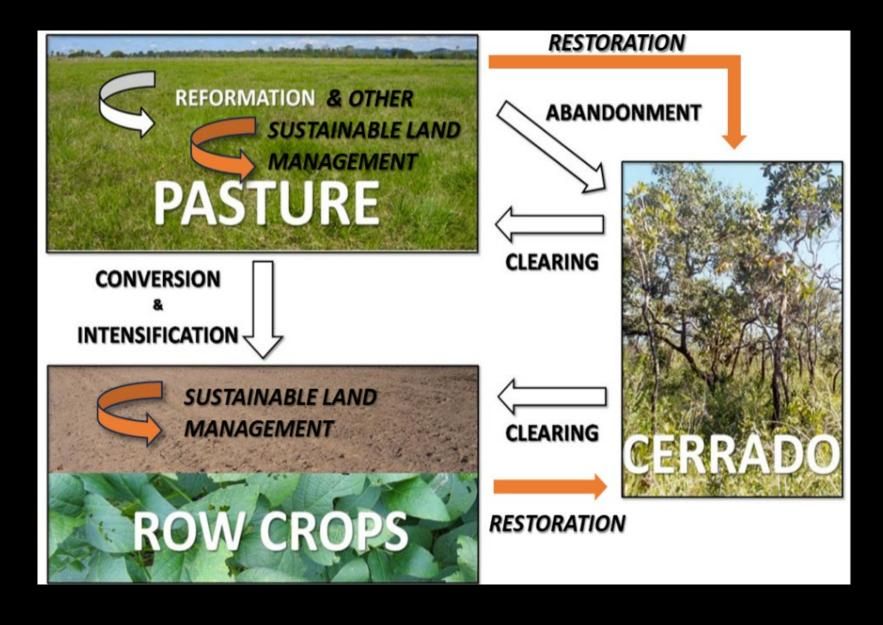
LCLUC Hot Spot

- Historically, Cerrado deforestation increases when Amazon deforestation decreases (happening again now)
- Highest observed rates= ~8,000km²/yr (2011, 2012)
- Agricultural development is likely the largest driver but poorly constrained in terms of underlying environmental and socioeconomic factors
- Indirect drivers also at play



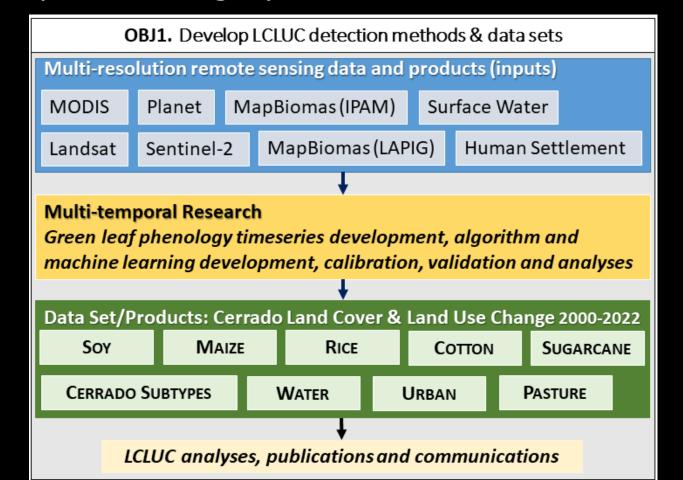


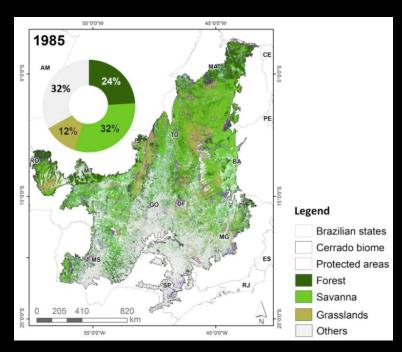
Cerrado LCLUC today



1. Develop LCLUC detection methods and data sets


• Remote sensing analysis for specific crop types and rotations, irrigated agriculture, and pastoral and agricultural abandonment within MapBiomas "cropland" category. New: full Cerrado extent, 2000-2023



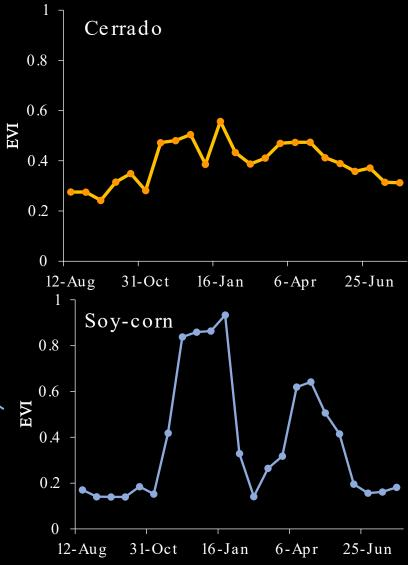


Cerrado land use circa 1985, provided by IPAM and MapBiomas. "Others" refers primarily to pasture lands (Alencar et al. 2020).

Remotely-sensed (EVI) phenology is very distinct for different land uses

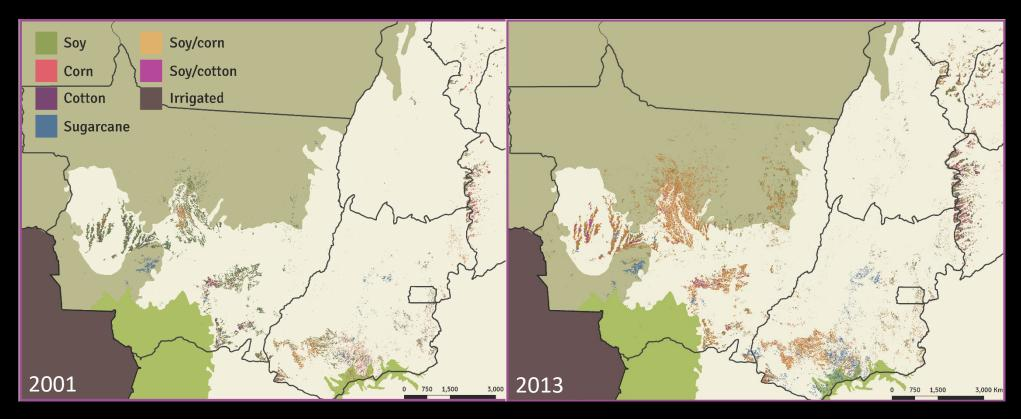


16-day, 250 m resolution MODIS Enhanced Vegetation Index (EVI) data



Galford et al. 2008 RSE, Spera et al. 2016 ERL

Example map outputs



Total land in agriculture 8,000,000 \rightarrow 15,200,000 ha 6-fold increase in soy/corn double cropping (833,000 ha \rightarrow 5,200,000 ha)

Spera et al. 2014

Remote sensing progress



Moving workflow to cloud-based computing and Python



Testing different machine learning algorithms



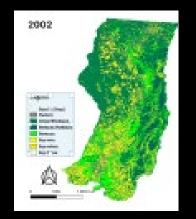
Preliminary results look strong

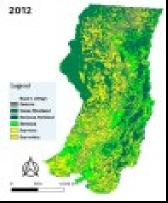


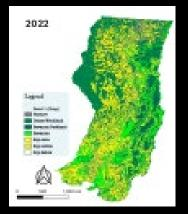
Updating ground-truth (cal/val) data for crop types or rotations



Work by Uyoyo Adeyemo, PhD Student/UVM







1. Develop LCLUC detection methods and data sets

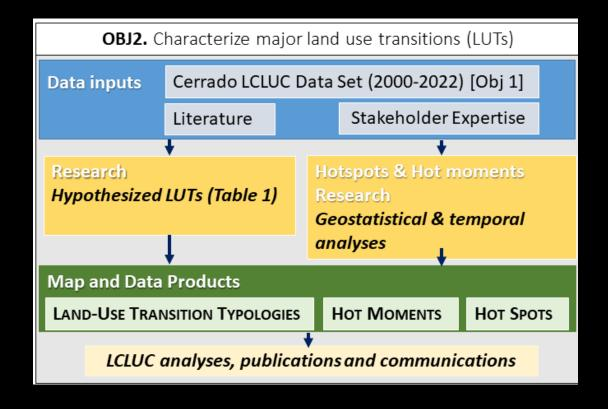
- How has Cerrado land use evolved? (2000-2023)
- Focus: crop types, including rotations, irrigated agriculture, and abandonment
- Opportunity: Integration of results into existing platforms as new additional resources (MapBiomas, LAPIG)
- Opportunity: cover crop mapping with IPAM

2. Characterize major land use transitions (LUTs)

- Where and when do hot spots and hot moments occur?
- Methods: LUT typologies, classes, geostatistical methods

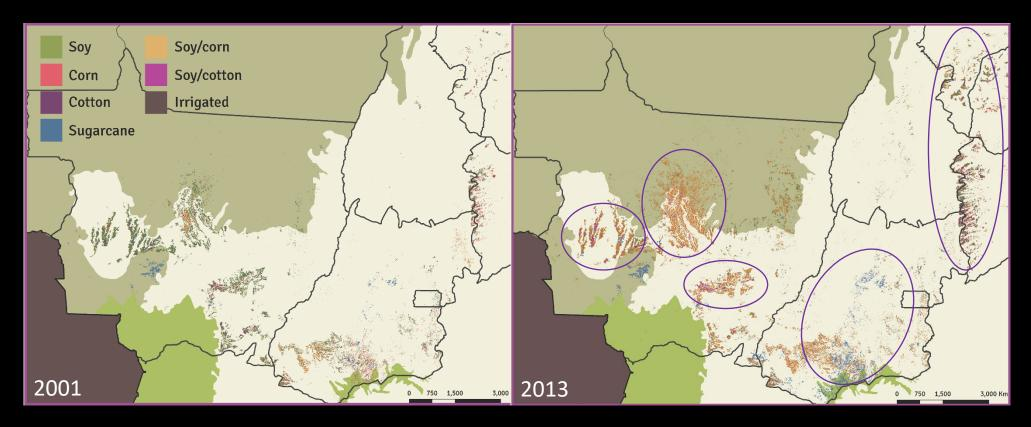


Dr. Ariane Rodrigues, Postdoc (June 2024)



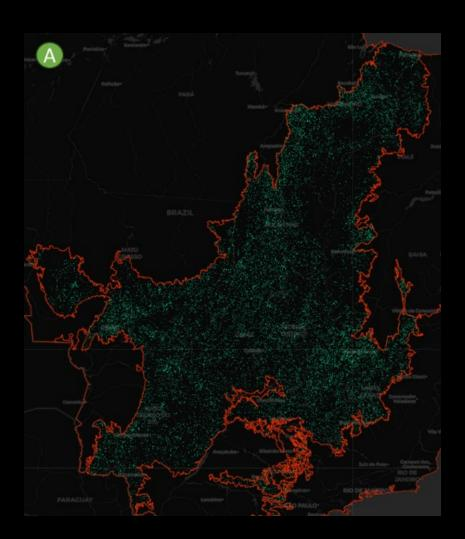
Hypothesized LUTs	Example
Deforestation	Cerrado → Pasture or Crops
Regrowth	Pasture or Crops→ Cerrado
Ag. Expansion	Fallow → Pasture or Crops Pasture → Crops
Ag. Intensification	Pasture → Crops Single Cropping → Double Cropping Single or Double Cropping → Irrigated Ag.

Example hotspots



Goal: apply geostatistical approaches to identify hot spots and hot moments and their distinguishing characteristics (environmental & socioeconomic)

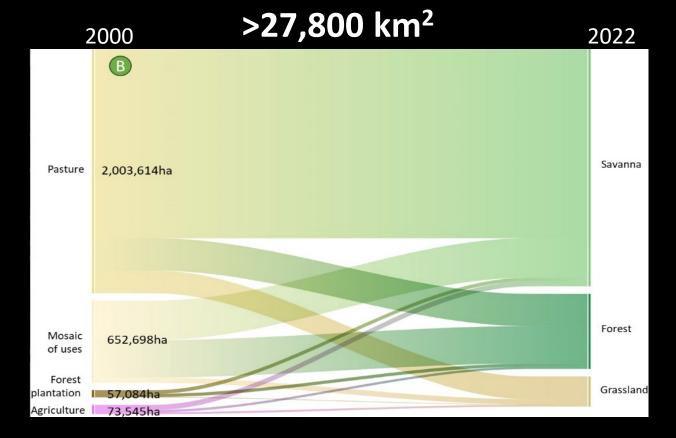
Regrowth (restoration?) a noteworthy LUT



- Diffuse, but large cumulative impact
- Great interest from regional partners

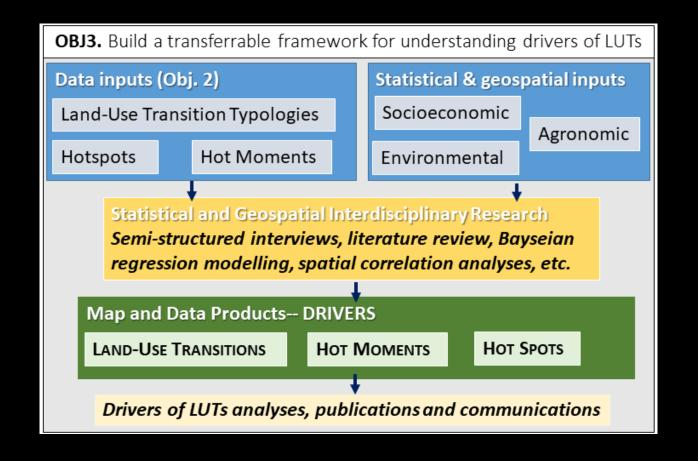


PhD Student



3. Understanding drivers of LUTs

- What factors influence a LUTs?
- Approach: LUT classes; socioeconomic data/surveys



Targeting incentives to scale up restoration in the Brazilian Cerrado



Literature review of the incentives to promote the restoration of grasslands and savanna ecosystems worldwide



Understanding the socioeconomic reality of restorers at the Cerrado – WHO



Understanding the drivers & motivations behind restoration – WHY



Matching incentives to different profiles of restorers to scale up restoration – HOW



Lara Monteiro, PhD
Student UVM/ Gund
Fellow

